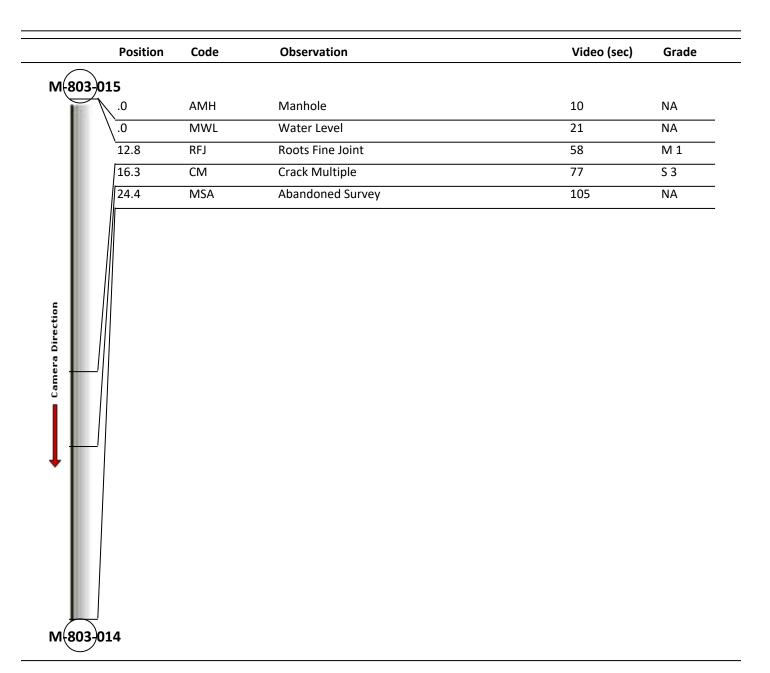

Date:	03/28/2018	Weather:		Coding:	PACP 6.0
Pipe Length (ft):	203.9	Owner:	NA	Pre Clean:	Not Known
P.O.#:		Surveyor:	Selasie Honu	PSR:	P-803-015-014
Customer:		Clean Date:	01/01/1900	Shape:	С
Street:	E NORTH ST		Flow Control:	Not Control	lled
City:	Hobart, IN		Year Renewed:		
Location:	Other		Tape/Media #:		
Purpose:	Not Known		Dia/Height:	10"	
Use:	Sanitary		Material:	VCP	
Drain Area:	NA		Lining:		
Category:	NA				
Comment:					
Location Details	:		Direction of Sur	vey: Upstream	
US MH:	M-803-014	DS MH:	M-803-015	Total Length Surveyed	(ft): <b>24.4</b>
D&M Index:	1.00	O&M Quick:	110	00 O&M Rating:	1.00
Structural Index:	3.00	Structural Qu	uick: 310	Ŭ	ng: <b>3.00</b>
Overall Index:	2.00	Overall Quicl	24		





Code: Description:	AMH Manhole
Distance (ft):	.0
Structural Grade:	0
O&M Grade:	0
Clock Start/From:	
Clock To:	
1st Value:	
2nd Value:	
Value Percent:	
Continuous Index:	
Within 8" of Joint:	NO
Remarks:	M-803-015

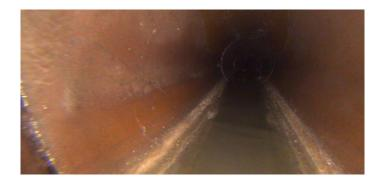


Code: MWL Description: Water Level

.0
0
0
5.000
NO

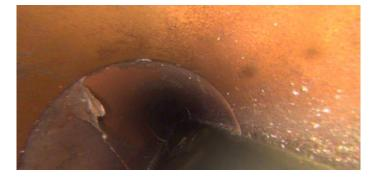


Code:	RFJ	
Description:	<b>Roots Fine Joint</b>	
Distance (ft):	12.8	
Structural Grade:	0	
O&M Grade:	1	
Clock Start/From:	9	
Clock To:	3	
1st Value:		
2nd Value:		
Value Percent:		
Continuous Index:		
Within 8" of Joint:	YES	
Remarks:		



Code:CMDescription:Crack Multiple

Distance (ft):	16.3	
Structural Grade:	3	
O&M Grade:	0	
Clock Start/From:	8	
Clock To:	9	
1st Value:		
2nd Value:		
Value Percent:		
Continuous Index:		
Within 8" of Joint:	YES	
Remarks:		



Code:	
Description:	

MSA Abandoned Survey

Distance (ft):	24.4
Structural Grade:	0
O&M Grade:	0
Clock Start/From:	
Clock To:	
1st Value:	
2nd Value:	
Value Percent:	
Continuous Index:	
Within 8" of Joint:	NO
Remarks:	debris