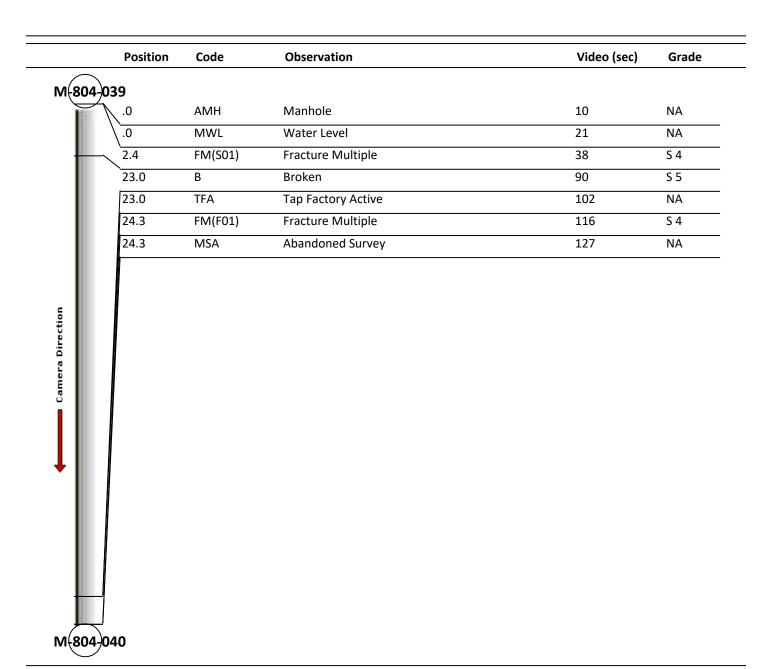
| Profile/Ph       | noto Observation | Report        |                   |                            | RedZor        |
|------------------|------------------|---------------|-------------------|----------------------------|---------------|
| Date:            | 04/10/2018       | Weather:      |                   | Coding:                    | PACP 6.0      |
| Pipe Length (f   | t): <b>197.1</b> | Owner:        | NA                | Pre Clean:                 | Not Known     |
| P.O.#:           |                  | Surveyor:     | Jen Costello      | PSR:                       | P-804-040-039 |
| Customer:        |                  | Clean Date:   | 01/01/1900        | Shape:                     | C             |
| Street:          | OFF N LIBERTY ST |               | Flow Control:     | Not Controlled             |               |
| City:            | Hobart, IN       |               | Year Renewed:     |                            |               |
| Location:        | Other            |               | Tape/Media #:     |                            |               |
| Purpose:         | Not Known        |               | Dia/Height:       | 12"                        |               |
| Use:             | Sanitary         |               | Material:         | VCP                        |               |
| Drain Area:      | NA               |               | Lining:           |                            |               |
| Category:        | NA               |               |                   |                            |               |
| Comment:         |                  |               |                   |                            |               |
| Location Detai   | ils:             |               | Direction of Surv | vey: Downstream            |               |
| US MH:           | M-804-039        | DS MH:        | M-804-040         | Total Length Surveyed (ft) | : 24.3        |
| D&M Index:       | 0.00             | O&M Quick:    | 000               | 0 O&M Rating:              | 0.00          |
| Structural Index | 4.20             | Structural Qu | uick: 514         | 4 Structural Rating:       | 21.00         |
| Overall Index:   | 4.20             | Overall Quick | . 514             |                            | 21.00         |



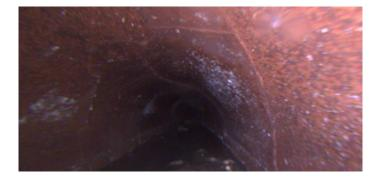


| Code:<br>Description: | AMH<br>Manhole |
|-----------------------|----------------|
| Distance (ft):        | .0             |
| Structural Grade:     | 0              |
| O&M Grade:            | 0              |
| Clock Start/From:     |                |
| Clock To:             |                |
| 1st Value:            |                |
| 2nd Value:            |                |
| Value Percent:        |                |
| Continuous Index:     |                |
| Within 8" of Joint:   | NO             |
| Remarks:              | M-804-039      |

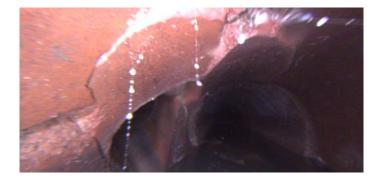


Code: MWL Description: Water Level

| Distance (ft):      | .0     |
|---------------------|--------|
| Structural Grade:   | 0      |
| O&M Grade:          | 0      |
| Clock Start/From:   |        |
| Clock To:           |        |
| 1st Value:          |        |
| 2nd Value:          |        |
| Value Percent:      | 20.000 |
| Continuous Index:   |        |
| Within 8" of Joint: | NO     |
| Remarks:            |        |




| Code:<br>Description: | FM<br>Fracture Multiple |
|-----------------------|-------------------------|
| Distance (ft):        | 2.4                     |
| Structural Grade:     | 4                       |
| O&M Grade:            | 0                       |
| Clock Start/From:     | 8                       |
| Clock To:             | 4                       |
| 1st Value:            |                         |
| 2nd Value:            |                         |
| Value Percent:        |                         |
| Continuous Index:     | S01                     |
| Within 8" of Joint:   | YES                     |
| Remarks:              |                         |



| Code:        | В      |
|--------------|--------|
| Description: | Broken |

| Distance (ft):      | 23.0 |
|---------------------|------|
| Structural Grade:   | 5    |
| O&M Grade:          | 0    |
| Clock Start/From:   | 9    |
| Clock To:           | 12   |
| 1st Value:          |      |
| 2nd Value:          |      |
| Value Percent:      |      |
| Continuous Index:   |      |
| Within 8" of Joint: |      |
| Remarks:            |      |



| Code:               | TFA                |
|---------------------|--------------------|
| Description:        | Tap Factory Active |
|                     |                    |
| Distance (ft):      | 23.0               |
| Structural Grade:   | 0                  |
| O&M Grade:          | 0                  |
| Clock Start/From:   | 9                  |
| Clock To:           |                    |
| 1st Value:          | 4.000              |
| 2nd Value:          |                    |
| Value Percent:      |                    |
| Continuous Index:   |                    |
| Within 8" of Joint: |                    |
| Remarks:            |                    |



Code:FMDescription:Fracture Multiple

| Distance (ft):      | 24.3 |
|---------------------|------|
| Structural Grade:   | 4    |
| O&M Grade:          | 0    |
| Clock Start/From:   | 8    |
| Clock To:           | 4    |
| 1st Value:          |      |
| 2nd Value:          |      |
| Value Percent:      |      |
| Continuous Index:   | F01  |
| Within 8" of Joint: | YES  |
| Remarks:            |      |



| Code:        |  |
|--------------|--|
| Description: |  |

MSA Abandoned Survey

| Distance (ft):      | 24.3   |
|---------------------|--------|
| Structural Grade:   | 0      |
| O&M Grade:          | 0      |
| Clock Start/From:   |        |
| Clock To:           |        |
| 1st Value:          |        |
| 2nd Value:          |        |
| Value Percent:      |        |
| Continuous Index:   |        |
| Within 8" of Joint: | NO     |
| Remarks:            | debris |