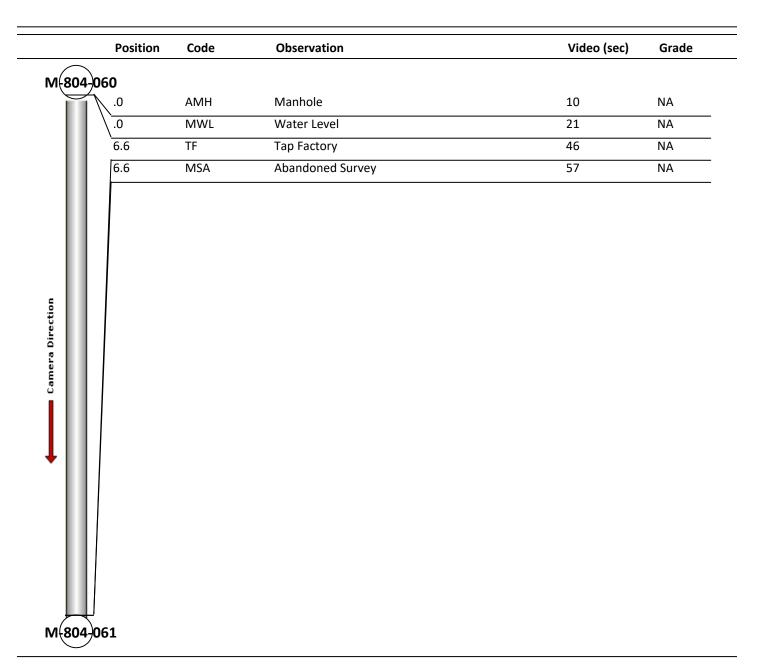


Profile/Ph	oto Observatio	n Report				RedZor
Date:	04/13/2018	Weather:			Coding:	PACP 6.0
Pipe Length (ft	:): <b>249.4</b>	Owner:	NA		Pre Clean:	Not Known
P.O.#:		Surveyor:	Jen Costello		PSR:	P-804-061-060
Customer:		Clean Date:	01/01/1900		Shape:	с
Street:	Lakewood Dr.		Flow Control:		Not Controlled	
City:	Hobart, IN		Year Renewed	:		
Location:	Other		Tape/Media #			
Purpose:	Not Known		Dia/Height:		12"	
Use:	Sanitary		Material:		VCP	
Drain Area:	NA		Lining:			
Category:	NA					
Comment:	NULL - Debris at e	ntrance MH-M-70	04-071			
Location Detai	ls:		Direction of Su	rvey:	Downstream	
US MH:	M-804-060	DS MH:	M-804-061	Total	Length Surveyed (ft):	6.6
D&M Index:	0.00	O&M Quick:	0	000	O&M Rating:	0.00
Structural Index:	0.00	Structural Qu	uick: 0	000	Structural Rating:	0.00
Overall Index:	0.00	Overall Quick	. 0	000	Overall Rating:	0.00





Code: Description:	AMH Manhole
Distance (ft):	.0
Structural Grade:	0
O&M Grade:	0
Clock Start/From:	
Clock To:	
1st Value:	
2nd Value:	
Value Percent:	
Continuous Index:	
Within 8" of Joint:	NO
Remarks:	M-804-060



Code: MWL Description: Water Level

Distance (ft): .0 Structural Grade: 0 O&M Grade: 0 Clock Start/From: Clock To: 1st Value: 2nd Value: Value Percent: 40.000 Continuous Index: Within 8" of Joint: NO Remarks:



Code: Description:	TF Tap Factory
Distance (ft):	6.6
Structural Grade:	0
O&M Grade:	0
Clock Start/From:	3
Clock To:	
1st Value:	4.000
2nd Value:	
Value Percent:	
Continuous Index:	
Within 8" of Joint:	
Remarks:	



Code: Description: MSA Abandoned Survey

6.6
0
0
NO
debris under water