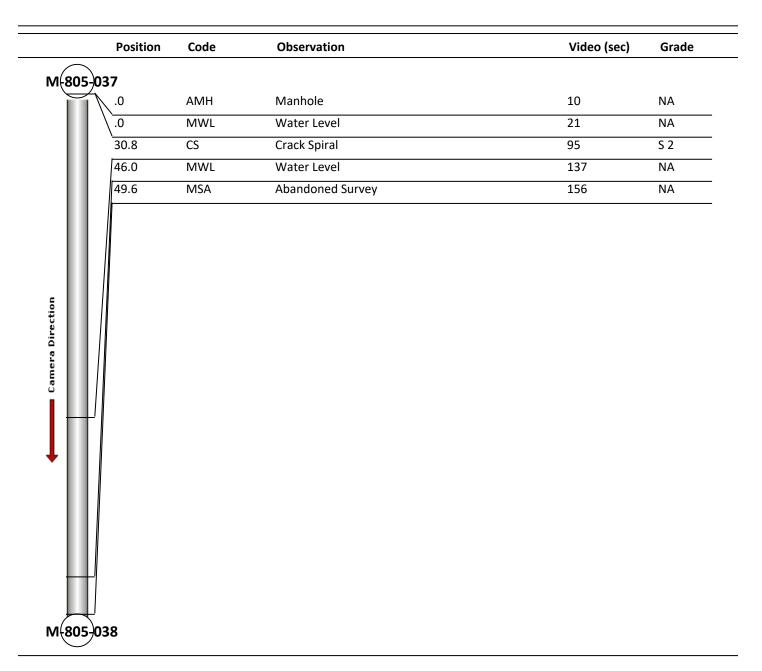


Profile/Ph	oto Observatior	n Report				RedZone
Date:	04/20/2018	Weather:			Coding:	PACP 6.0
Pipe Length (ft	): <b>156.1</b>	Owner:	NA		Pre Clean:	Not Known
P.O.#:		Surveyor:	Byrd Fitzge	erald	PSR:	P-805-037-038
Customer:		Clean Date:	01/01/190	0	Shape:	с
Street:	Devonshire St.		Flow Contro	l:	Not Controlled	
City:	Hobart, IN		Year Renew	ed:		
Location:	Other		Tape/Media	#:		
Purpose:	Not Known		Dia/Height:		12"	
Use:	Sanitary		Material:		VCP	
Drain Area:	NA		Lining:			
Category:	NA					
Comment:						
Location Detail	ls:		Direction of	Survey:	Upstream	
US MH:	M-805-038	DS MH:	M-805-037	T	Fotal Length Surveyed (ft):	49.6
0&M Index:	0.00	O&M Quick:		0000	O&M Rating:	0.00
tructural Index:	2.00	Structural Qu	uick:	2100	Structural Rating:	2.00
Overall Index:	2.00	Overall Quic		2100	Overall Rating:	2.00





Code: Description:	AMH Manhole
Distance (ft):	.0
Structural Grade:	0
O&M Grade:	0
Clock Start/From:	
Clock To:	
1st Value:	
2nd Value:	
Value Percent:	
Continuous Index:	
Within 8" of Joint:	NO
Remarks:	M-805-037



Code: MWL Description: Water Level

.0
0
0
25.000
NO



Code:	CS
Description:	Crack Spiral
Distance (ft):	30.8
Structural Grade:	2
O&M Grade:	0
Clock Start/From:	1
Clock To:	4
1st Value:	
2nd Value:	
Value Percent:	
Continuous Index:	
Within 8" of Joint:	YES
Remarks:	



Code: MWL Description: Water Level

Distance (ft):	46.0
Structural Grade:	0
O&M Grade:	0
Clock Start/From:	
Clock To:	
1st Value:	
2nd Value:	
Value Percent:	50.000
Continuous Index:	
Within 8" of Joint:	NO
Remarks:	

Code:	
Description:	

MSA Abandoned Survey

Distance (ft):	49.6
Structural Grade:	0
O&M Grade:	0
Clock Start/From:	
Clock To:	
1st Value:	
2nd Value:	
Value Percent:	
Continuous Index:	
Within 8" of Joint:	NO
Remarks:	debris under water