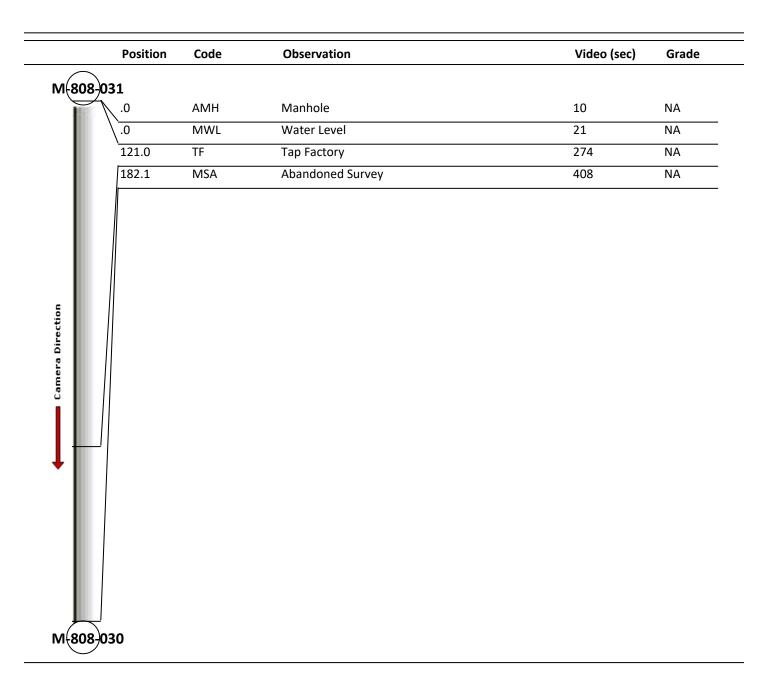
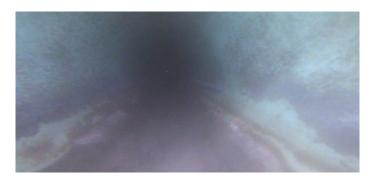
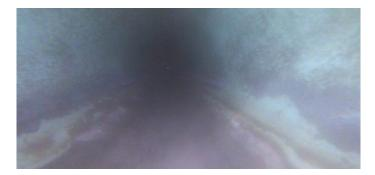
Profile/Ph	oto Observation	Report				RedZone
Date:	10/12/2018	Weather:			Coding:	PACP 6.0
Pipe Length (ft): 394.2	Owner:	NA		Pre Clean:	Not Known
P.O.#:		Surveyor:	Selasie Ho	onu	PSR:	P-808-030-031
Customer:		Clean Date:	01/01/19	00	Shape:	C
Street:	S HOBART RD		Flow Control:		Not Controlled	
City:	Hobart, IN		Year Renew	ved:		
Location:	Light Highway		Tape/Media	a #:		
Purpose:	Routine Assessment	t	Dia/Height:		12"	
Use:	Sanitary		Material:		PVC	
Drain Area:	NA		Lining:			
Category:	NA					
Comment:						
Location Details:			Direction of	f Survey:	Downstream	
US MH:	M-808-031	DS MH:	M-808-030		Total Length Surveyed (ft)	: 182.1
0&M Index:	0.00	O&M Quick:		0000	O&M Rating:	0.00
tructural Index:		Structural Qu	uick:	0000	Structural Rating:	0.00
Overall Index:	0.00	Overall Quick	<:	0000	Overall Rating:	0.00





AMH Manhole	
.0	
0	
0	
NO	
M-808-031	



Code: MWL Description: Water Level

Distance (ft):	.0
Structural Grade:	0
O&M Grade:	0
Clock Start/From:	
Clock To:	
1st Value:	
2nd Value:	
Value Percent:	5.000
Continuous Index:	
Within 8" of Joint:	NO
Remarks:	



TF Tap Factory
121.0
0
0
3
4.000



Code: Description: MSA Abandoned Survey

Distance (ft):	182.1
Structural Grade:	0
O&M Grade:	0
Clock Start/From:	
Clock To:	
1st Value:	
2nd Value:	
Value Percent:	
Continuous Index:	
Within 8" of Joint:	NO
Remarks:	camera stopped