## **Profile/Photo Observation Report**



Date: 03/23/2018 Weather: Coding: **PACP 6.0** Pipe Length (ft): 164.6 Owner: NA Pre Clean: **Not Known** P.O.#: **Justin Gonzales** PSR: P-903-005-006 Surveyor:

Customer: Clean Date: 01/01/1900 Shape: C

Street: E 38TH AVE & SPENCER PL Flow Control: Not Controlled

City: Hobart, IN Year Renewed:
Location: Other Tape/Media #:

Purpose: Not Known Dia/Height: 10"
Use: Sanitary Material: PVC

Drain Area: NA Lining:

Category: NA

Comment:

Location Details: Direction of Survey: **Upstream** 

US MH: M-903-005 DS MH: M-903-006 Total Length Surveyed (ft): 157.3

4.00 4.00 O&M Index: O&M Quick: O&M Rating: 0.00 0000 0.00 Structural Index: Structural Quick: Structural Rating: 4.00 4.00 Overall Index: Overall Quick: Overall Rating:

Posi	ition Code	Observation	Video (sec)	Grade
903-006				
0.	AMH	Manhole	10	NA
\0	MWL	Water Level	21	NA
35.1	MWL	Water Level	103	NA
/75.7	MCU	Camera Underwater	195	M 4
85.4	TF	Tap Factory	226	NA
106.	5 MWL	Water Level	280	NA
128.	0 MWL	Water Level	334	NA
147.	1 TF	Tap Factory	384	NA
157.	3 AMH	Manhole	416	NA

Code:



Description:	Manhole	
Distance (ft):	.0	
Structural Grade:  O&M Grade:	0	
Clock Start/From: Clock To: 1st Value:		
2nd Value: Value Percent:		
Continuous Index: Within 8" of Joint:	NO	
Remarks:	M-903-006	

AMH



Code: MWL

Description: Water Level

Distance (ft): .0
Structural Grade: 0
O&M Grade: 0
Clock Start/From:

Clock To: 1st Value: 2nd Value:

Value Percent:

Continuous Index:

Within 8" of Joint:

Remarks:

5.000

NO

terriarits.

Code:

 $\mathbf{MWL}$ 

Description:

**Water Level** 



Distance (ft): **35.1**Structural Grade: **0** 

O&M Grade: **0** 


Clock Start/From: Clock To: 1st Value: 2nd Value:

Value Percent: 30.000

Continuous Index:

Within 8" of Joint: NO

Remarks:



Code: MCU

Description: Camera Underwater

Distance (ft): 75.7
Structural Grade: 0
O&M Grade: 4

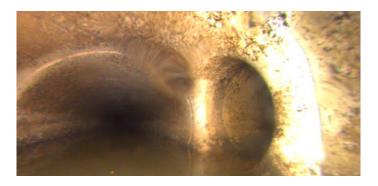
Clock Start/From:

Clock To: 1st Value: 2nd Value: Value Percent: Continuous Index:

Within 8" of Joint:

Remarks:

NO



Code: **TF** 

Description: Tap Factory

Distance (ft): 85.4
Structural Grade: 0

O&M Grade: 0

Clock Start/From: 3

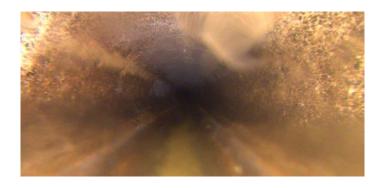
Clock To:

2nd Value:

1st Value: **4.000** 

Value Percent: Continuous Index: Within 8" of Joint:

Remarks:



Code: MWL
Description: Water Level

Distance (ft): 106.5
Structural Grade: 0
O&M Grade: 0

Clock Start/From:

Clock To: 1st Value: 2nd Value:

Value Percent: 5.000

Continuous Index:

Within 8" of Joint:

Remarks:

NO



Code: MWL

Description: Water Level

Distance (ft): 128.0
Structural Grade: 0
O&M Grade: 0

Clock Start/From:

Clock To: 1st Value: 2nd Value:


Value Percent: 20.000

NO

Continuous Index:

Within 8" of Joint:

Remarks:



Code: **TF** 

Description: Tap Factory

Distance (ft): 147.1
Structural Grade: 0
O&M Grade: 0
Clock Start/From: 3

Clock To:

1st Value: **4.000** 

2nd Value: Value Percent: Continuous Index: Within 8" of Joint:

Remarks:



Code: AMH
Description: Manhole

Distance (ft): 157.3
Structural Grade: 0
O&M Grade: 0

Clock Start/From:

Clock To:
1st Value:
2nd Value:
Value Percent:
Continuous Index:

Within 8" of Joint: NO

Remarks: M-903-005