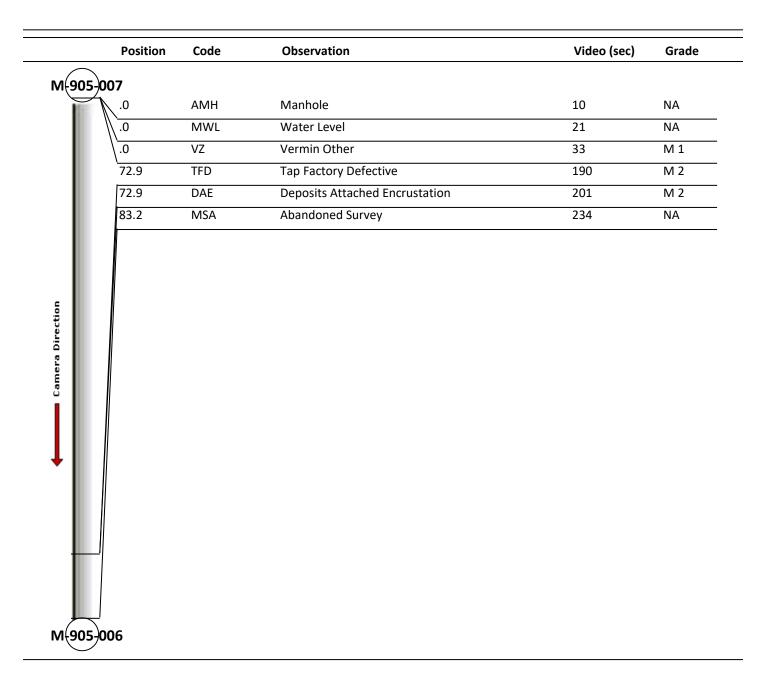
Profile/Ph	oto Observatio	n Report			RedZone
Date:	04/24/2018	Weather:		Coding:	PACP 6.0
Pipe Length (ft)): 310.2	Owner:	NA	Pre Clean:	Not Known
P.O.#:		Surveyor:	Jen Costello	PSR:	P-905-007-006
Customer:		Clean Date:	01/01/1900	Shape:	C
Street:	SULLIVAN ST		Flow Control:	Not Controlle	k
City:	Hobart, IN		Year Renewed:		
Location:	Light Highway		Tape/Media #:		
Purpose:	Maintenance Rela	ated	Dia/Height:	10"	
Use:	Sanitary		Material:	PVC	
Drain Area:	NA		Lining:	Cured in Place	
Category:	NA				
Comment:	Flow direction wr	ong. Reverse setu	p. Debris at 81'.		
Location Detail	s:		Direction of Surv	vey: Upstream	
US MH:	M-905-006	DS MH:	M-905-007	Total Length Surveyed (ft): 83.2
0&M Index:	1.67	O&M Quick:	221	1 O&M Rating:	5.00
tructural Index:	0.00	Structural Qu	uick: 000	00 Structural Rating	0.00
Overall Index:	1.67	Overall Quick	c: 221	1 Overall Rating:	5.00





Code: Description:	AMH Manhole
Distance (ft):	.0
Structural Grade:	0
O&M Grade:	0
Clock Start/From:	
Clock To:	
1st Value:	
2nd Value:	
Value Percent:	
Continuous Index:	
Within 8" of Joint:	NO
Remarks:	M-905-007




Code: MWL Description: Water Level

Distance (ft): .0 Structural Grade: 0 O&M Grade: 0 Clock Start/From: Clock To: 1st Value: 2nd Value: Value Percent: 5.000 Continuous Index: Within 8" of Joint: NO Remarks:



Code: Description:	VZ Vermin Other
Distance (ft):	.0
Structural Grade:	0
O&M Grade:	1
Clock Start/From:	
Clock To:	
1st Value:	1.000
2nd Value:	
Value Percent:	
Continuous Index:	
Within 8" of Joint:	
Remarks:	Frog



Code: Description:	TFD Tap Factory Defective
Distance (ft):	72.9
Structural Grade:	0
O&M Grade:	2
Clock Start/From:	2
Clock To:	
1st Value:	4.000
2nd Value:	
Value Percent:	
Continuous Index:	
Within 8" of Joint:	
Remarks:	dae




Distance (ft):	72.9
Structural Grade:	0
O&M Grade:	2
Clock Start/From:	1
Clock To:	4
1st Value:	
2nd Value:	
Value Percent:	5.000
Continuous Index:	
Within 8" of Joint:	NO
Remarks:	

DAE

Deposits Attached Encrustation

Code:

Description:



Code:MSADescription:Abandoned Survey

Distance (ft):	83.2	
Structural Grade:	0	
O&M Grade:	0	
Clock Start/From:		
Clock To:		
1st Value:		
2nd Value:		
Value Percent:		
Continuous Index:		
Within 8" of Joint:	NO	
Remarks:	debris	